

ACN 003 254 395

Level 1, 80 Chandos Street, St Leonards NSW 2065 (PO Box 956, Crows Nest NSW 1585)

Telephone: (02) 9906 5220 Facsimile: (02) 9906 5233

Email: pts@platsearch.com.au Website: www.platsearch.com.au

16 April 2008

Company Announcements Office Australian Securities Exchange

Broker Presentations

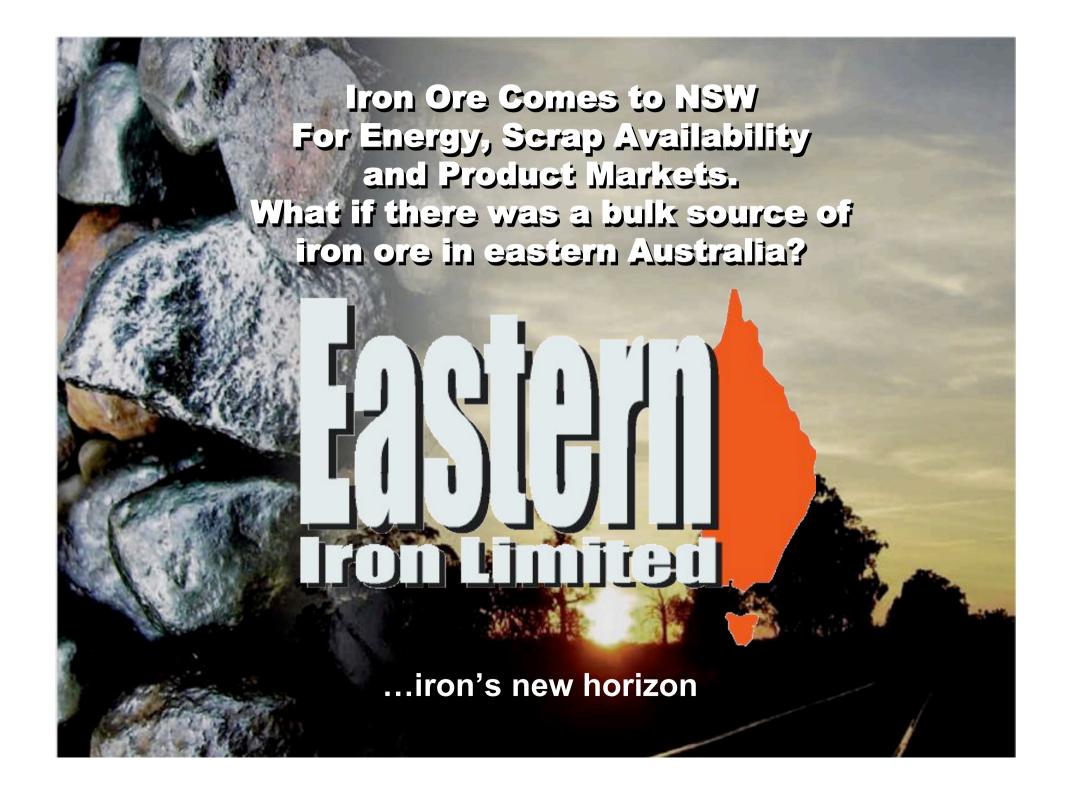
Attached is a PowerPoint presentation which is being used by PlatSearch and Eastern Iron in presentations to brokers.

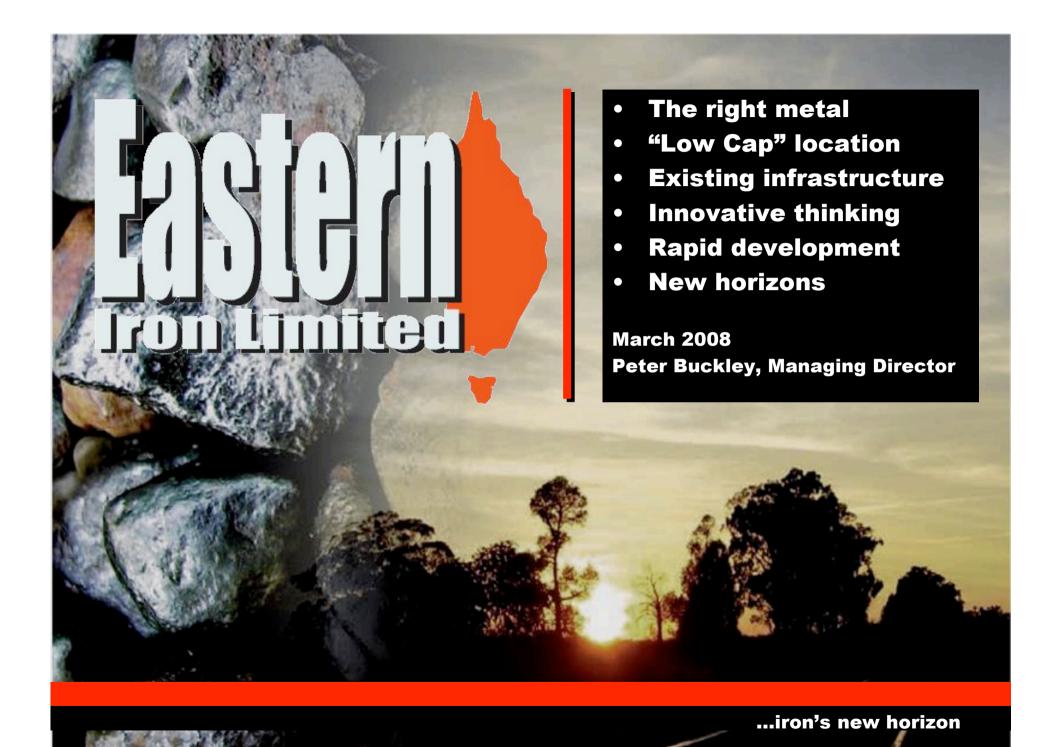
Bob Richardson

Managing Director

Please direct any questions to Bob Richardson on (02) 9906 5220 or 0414 592 080.

announcement pp 16 apr 08.doc/rac





Eastern Iron - Snapshot

EXECUTIVE SUMMARY

- ASX Listing June Quarter 2008
- PlatSearch NL spin-out of iron ore assets
- Minimum subscription \$2.5 million
- Maximum Subscription \$5.0 million
- 80% interest in 15 Exploration Licences
- Can earn 100% (PTS retains a 2.0% NSR)





Cobar Project

- Potential Direct Shipping Ore and upgrade channel and detrital deposits
- >50% Fe at the "mine gate", studies show potential for beneficiation
- Road and rail links to existing port and loading infrastructure in Newcastle

Main Line Project


- Potential Direct Shipping Ore and upgrade channel and detrital deposits
- Road and rail links to existing port and loading infrastructure at Port Kembla (or SA)
- Potential beneficiation upgrade and domestic sales
- Investigation of further downstream processing, pelletisation, pig iron...



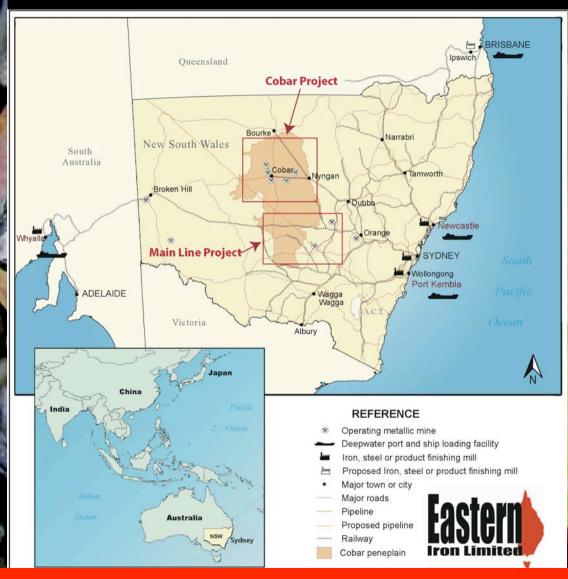
Eastern Australia's 1st Bulk Tonnage Iron Ore Project

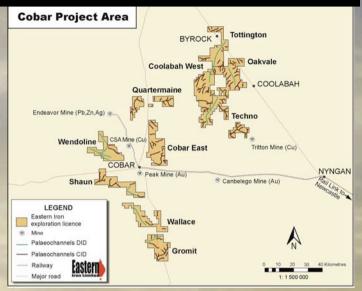
- Early stage sampling and assay results indicate that an ex-mine product of >50% Fe is feasible
- Ore characterisation studies by the University of Western Sydney and limited crush and grind tests suggest there is scope for further low cost beneficiation to produce ore grade concentrates
- Subject to results of further work, early results indicate a very large tonnage potential is possible

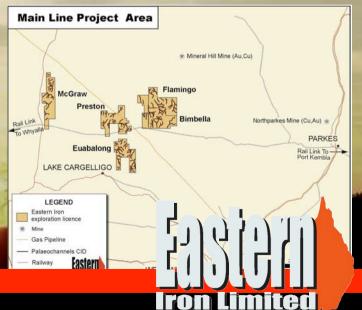


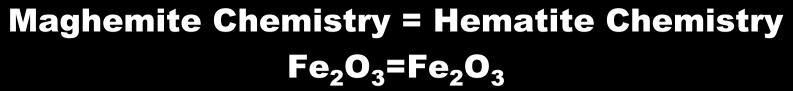


FIFTEEN GRANTED EXPLORATION LICENCES LOCATED IN THE LACHLAN FOLD BELT NEAR SIX OPERATING MINES











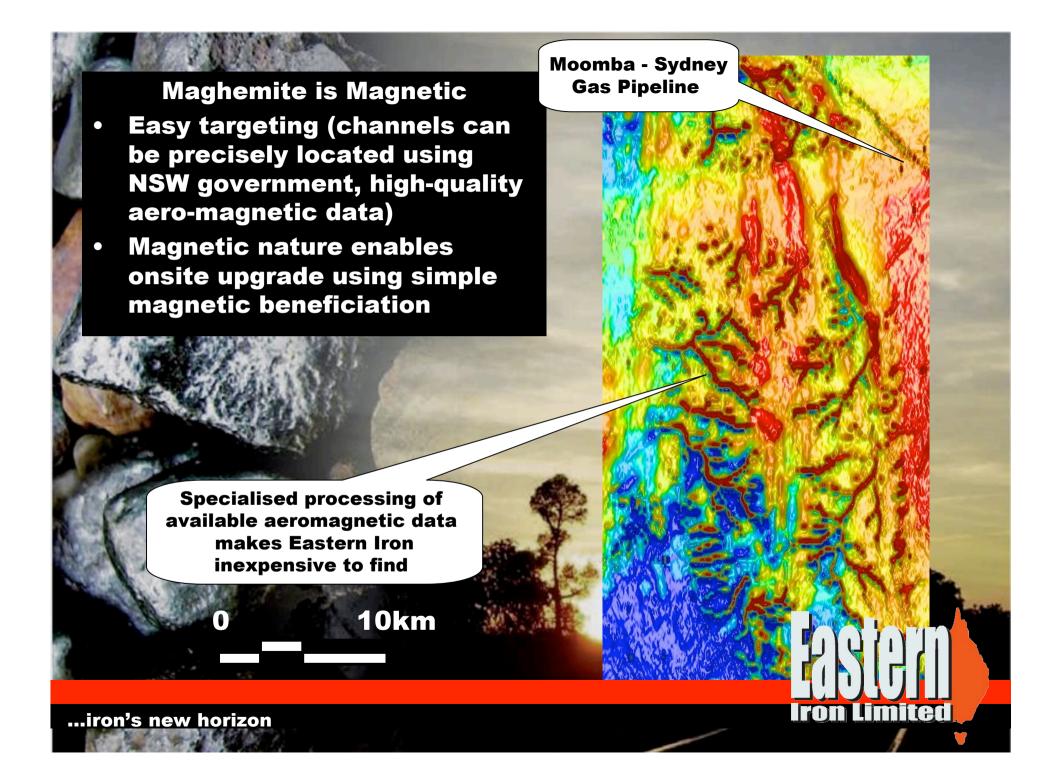
...iron's new horizon

Iron Limi

Work Program Completed


- Specialist processing of aeromagnetic data
- Aircore drilling of selected targets
- Simple barrel magnet separation tests
- Further crush and reseparation Tests (Metcon Laboratories, Sydney, NSW)
- Bulk oxide and trace element analysis (Genalysis Laboratories, Perth WA)
- Investigating existing infrastructure options ("well connected" road, rail, ports, VIC, NSW)

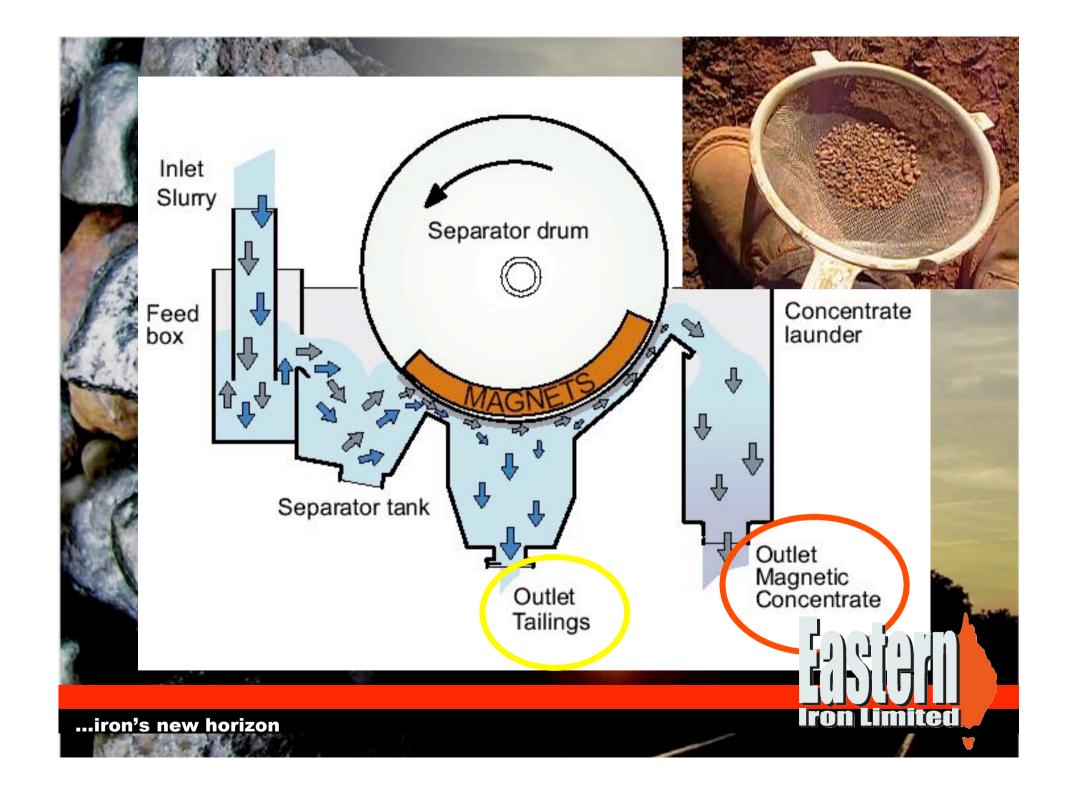


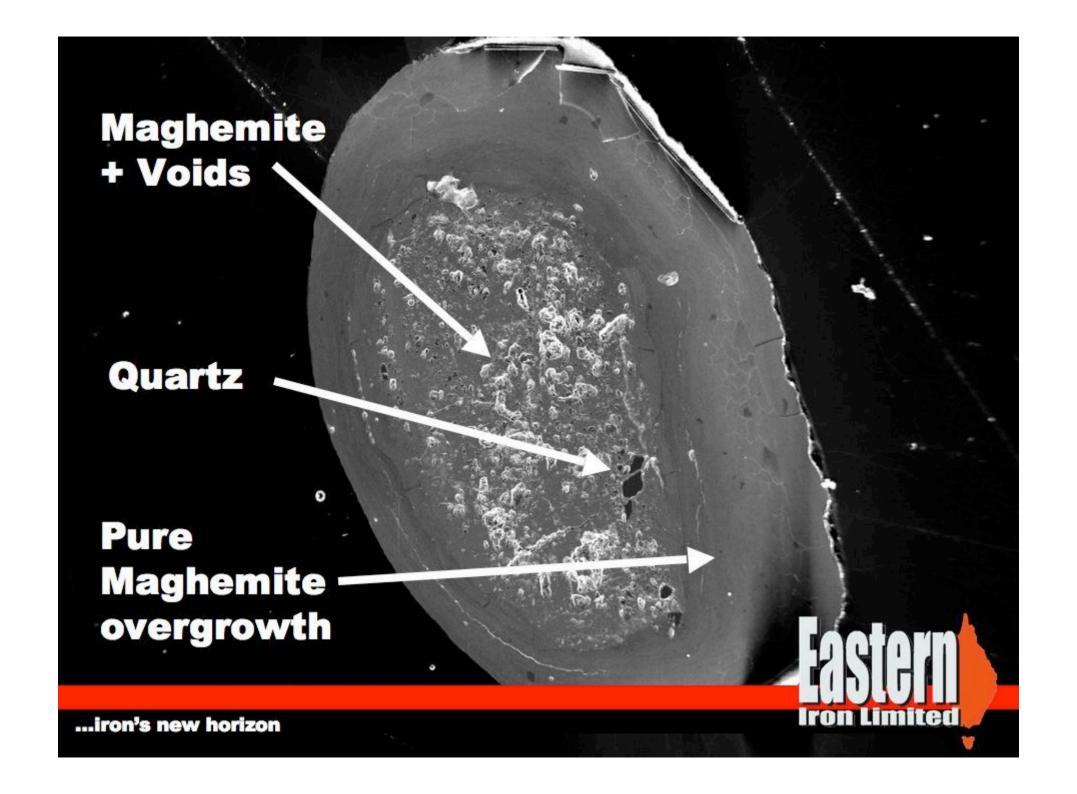




TYPICAL AIRCORE DRILL SECTION ACROSS A PALAEOCHANNEL









"Ex mine" lump grades approaching DSO

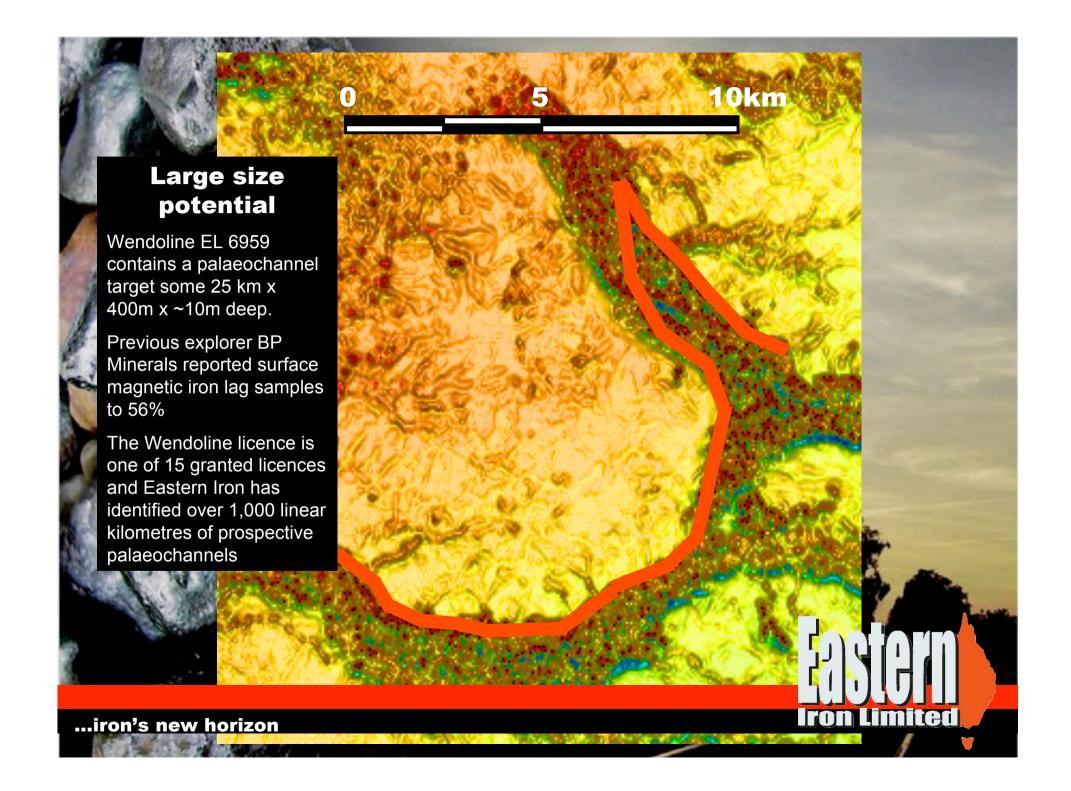
Prospect	Fe%	CaFe%	Fe ₂ O ₃ %	Al ₂ O ₃ %	SiO ₂ %	P%	S%	LOI%
Powerline	42.86	44.59	61.28	10.74	20.24	0.029	0.079	3.89
Belah	47.79	49.53	68.33	10.41	14.73	0.034	0.032	3.51
Carpenters	44.12	45.90	63.08	11.77	17.86	0.03	0.03	3.90
Gadsby	50.78	52.48	72.6	8.2	12.77	0.028	0.03	3.24

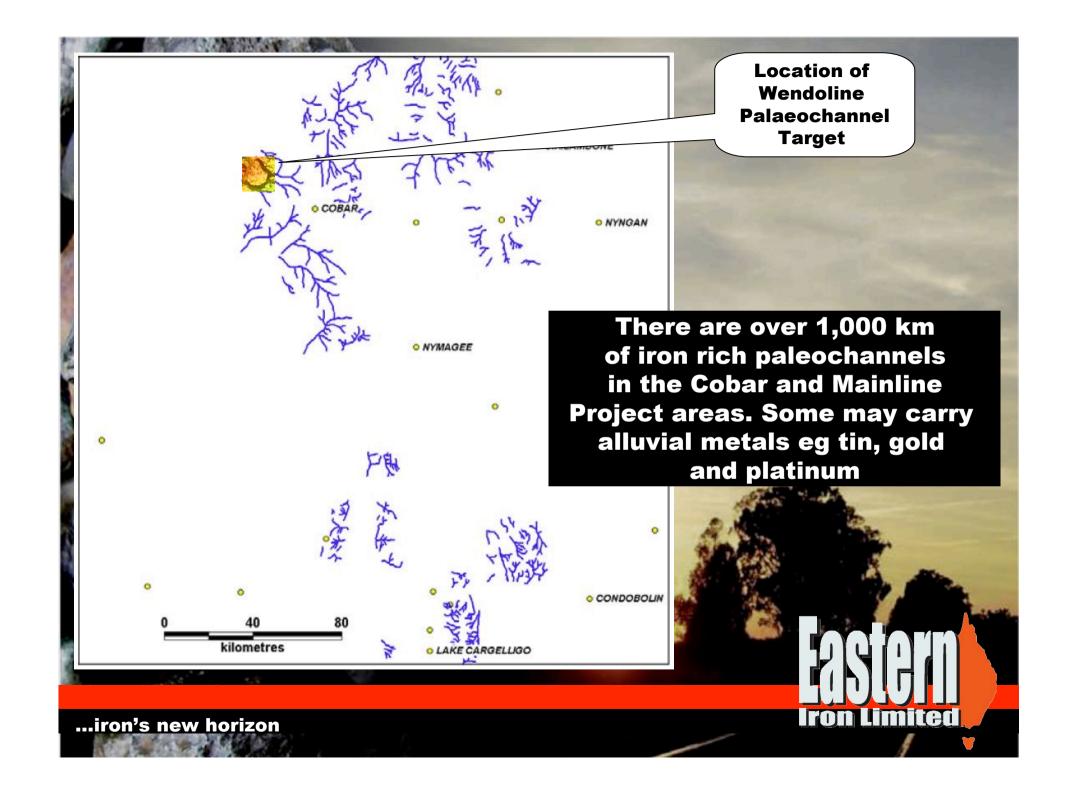


Grinding beneficiation tests enhance grades

Prospect	Fe%	CaFe%	Fe ₂ O ₃ %	Al ₂ O ₃ %	SiO ₂ %	P%	S%	LOI%
Carpenters composite	50.17	51.67	71.73	9.75	12.38	0.029	0.021	2.91
Gadsby	55.73	56.82	79.68	6.87	8.36	0.03	0.045	1.91

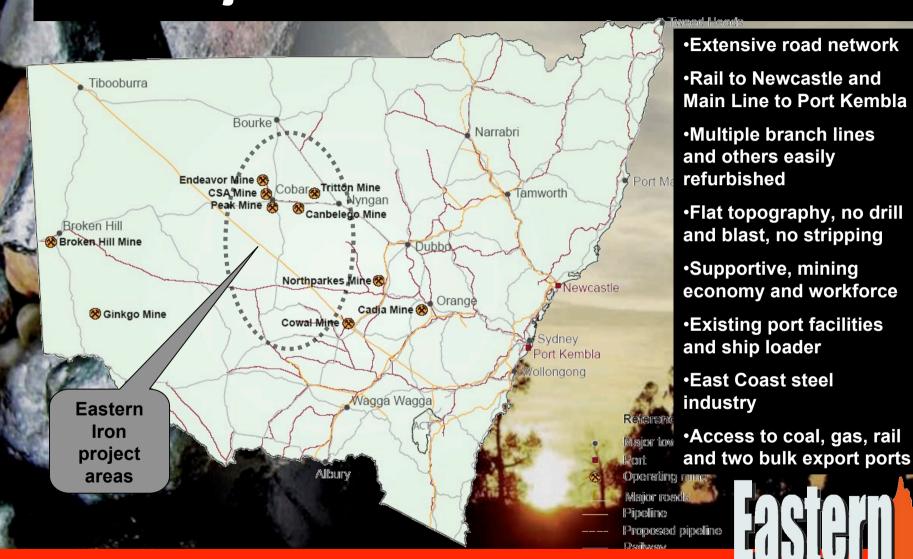






EASTERN IRON Projects are in infrastructure-rich NSW

Iron Limited



Some projects further west =

- Drill and blast
- Overburden
- No roads
- No rail
- No loader
- No Port

Cobar and Main Line NSW =

- Free digging
- Surficial
- Roads
- Rail
- Loader
- Two port options



Cobar Projectsustainable solutions




- Invasive woody weed
- Pasture legralation
- Drought
- Rural uner poyment
- Mines valuera le to metal price fluctuations

- Native plant regeneration
- Pasture improvement
- Drought proofing
- Rural employment
- Long term mining operation with stable working

"...developing safe, environmentally sustainable operations that promote vibrant regional communities"







Project Type

Maghemite CID and DID

Onsite beneficiation

"ex-mine" grade = 45% - 53% Fe

Hematite CID and DID

Onsite beneficiation

"ex-mine" grade = 45% - 55% Fe

Magnetite Iron sands
Onsite beneficiation and Pig Fe
"ex-mine" grade = 50%

Hematite CID

DSO Iron ore

"ex-mine" grade = 57% Fe

Market Cap*

\$9.2 Million
(assuming full subscription)

\$142 Million

\$81 Million

\$32 Million

Market Cap as at 25/3/2008 (Source CommSec)



EXECUTIVE SUMMARY - Management


A team of corporate and exploration achievers with boots, hammer (and magnet) geology and geophysics

Peter Buckley with Anna Heitzmann - Eastern Iron

Landholder Negotiation and Sampling

Glenn Goodacre, BA (Macquarie) -Non-Executive Chairman of the Board

Investor in resources and private equities Extensive boardroom experience Glenn brings broad business strategy and commercial experience to the Board of Eastern Iron.



Peter Buckley, BSc, Hons (New England) -Managing Director

14 yeas experience in exploration geology, project generation and resource development. Plutonic Resources, Lachlan Resources and Homestake Gold of Australia. Peter has also worked in government geological research, geoscience data provision, management and state promotion.



Wendy Corbett, BSc, Dip Ed (Sydney), MAIG -**Non-Executive Director**

35 years experience in mineral exploration and administration. She is a member of the New South Wales Geological Advisory Committee that advises the Minister for Mineral Resources on matters relating to the Geological Survey of NSW and is an AIG councillor.



Bob Richardson, BSc (Sydney), BE (Hons) (Syd), MAusIMM, MASEG - Non-Executive Director

42 years experience in mineral management, geophysics and exploration technology. Bob was a co-founder of PlatSearch NL in 1987. He is a non-executive Director of Western Plains Resources Ltd and Crossland Uranium Mines Limited.



Michelle Lilley, B Bus (Western Sydney) -Company Secretary


13 years in financial and management accounting. Finance Manager for an ASX listed company in the bioscience industry and is a financial accountant for Western Plains Resources, a successful iron ore development company. Michelle is also a company secretary for an ASX listed company in the educational software industry.



Iron Limited

Troy Carey - Eastern Iron Field Technician and **Logistics Contractor samples NSW iron ore**





- The right metal
- Premium location
- Existing infrastructure
- Innovative thinking
- Rapid development
- New horizons

Peter Buckley - Managing Director

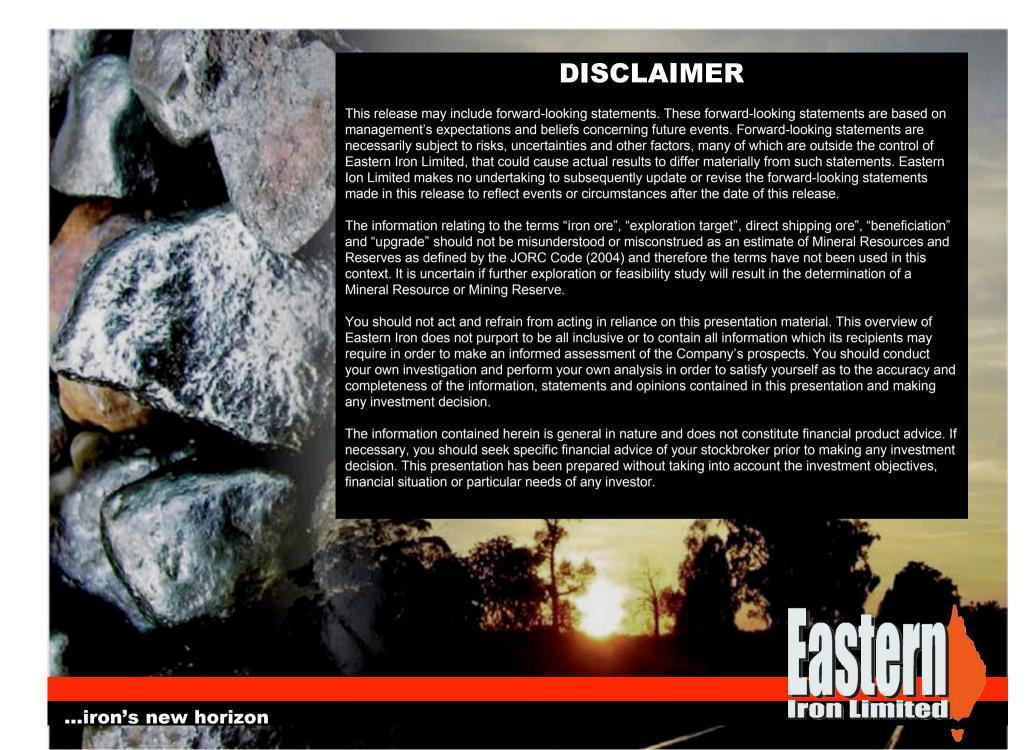
Suite 3, Level 1, 80 Chandos Street, St Leonards NSW 2065

Telephone: +61 2 9906 7551

Facsimile: +61 2 9906 5233

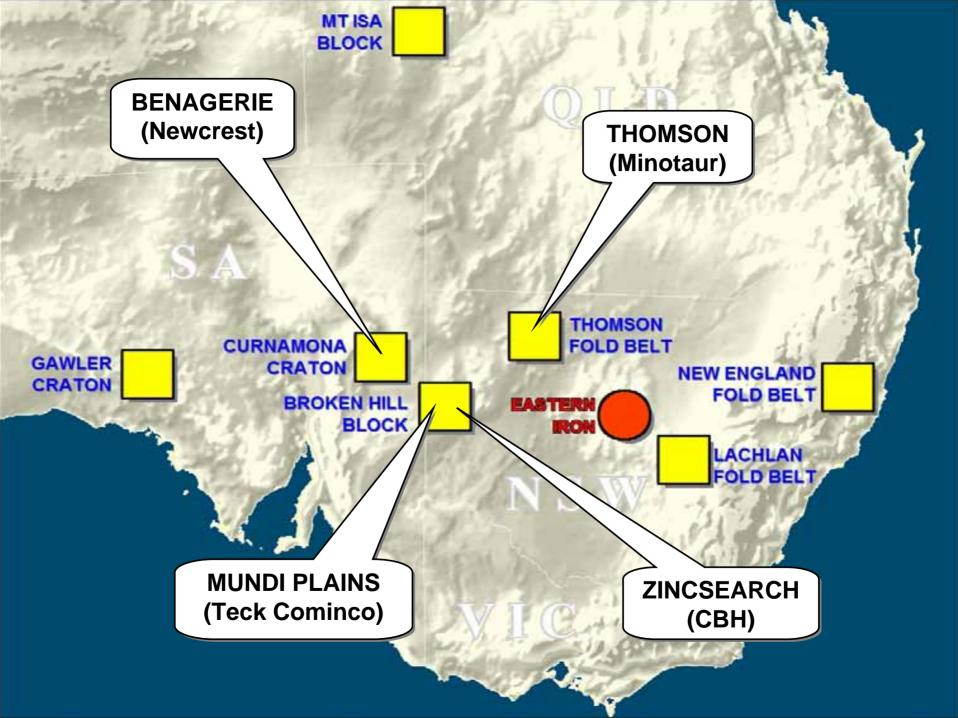
E: info@easterniron.com.au

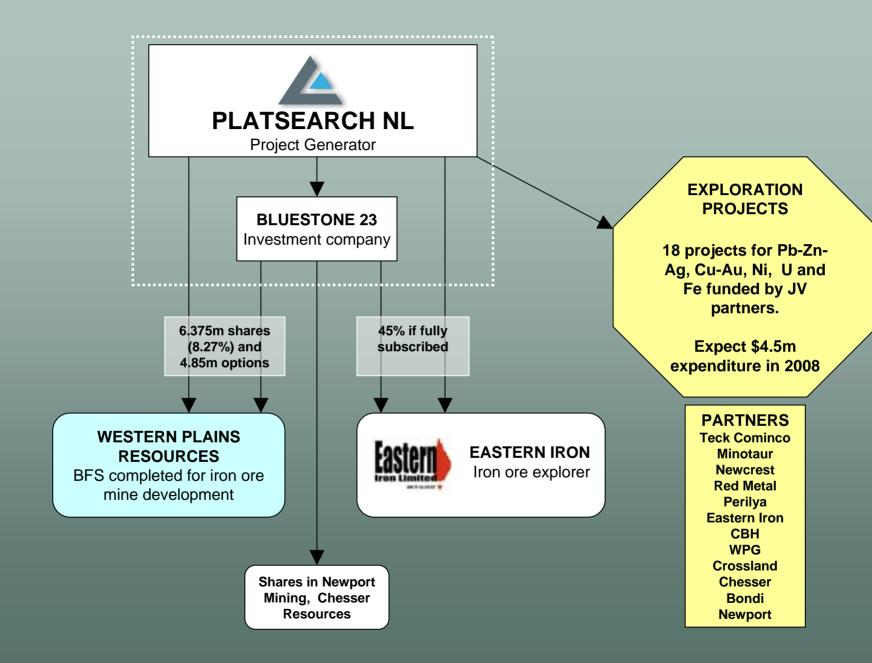
W: www.easterniron.com.au



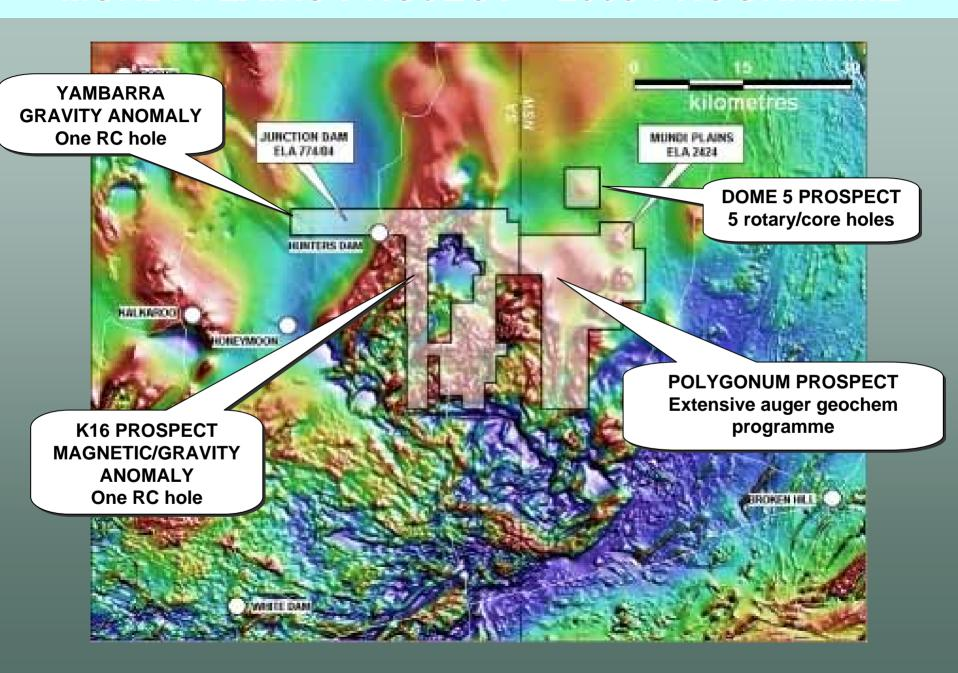




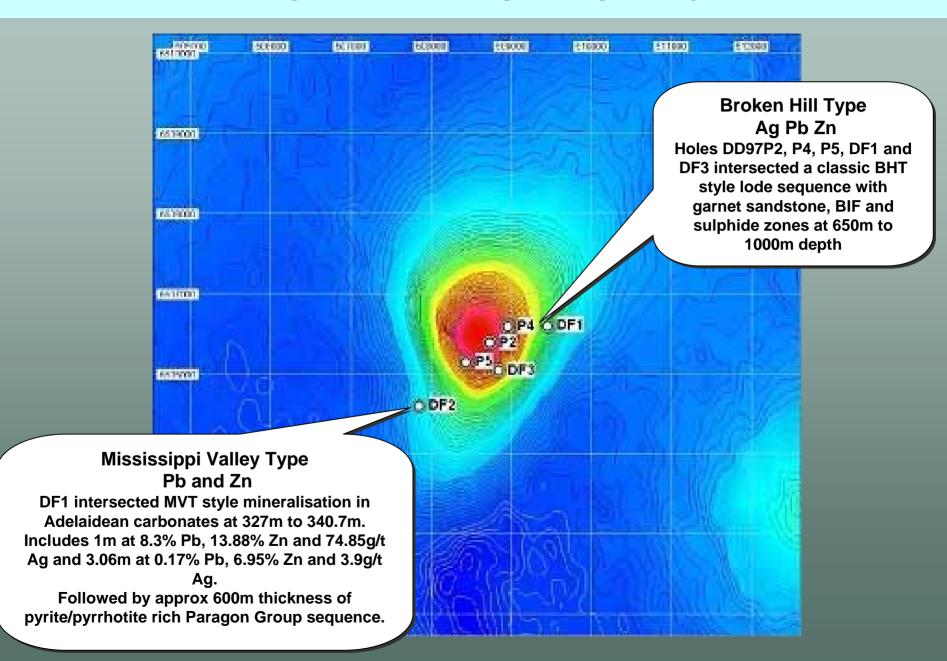





MUNDI PLAINS PROJECT - 2008 PROGRAMME



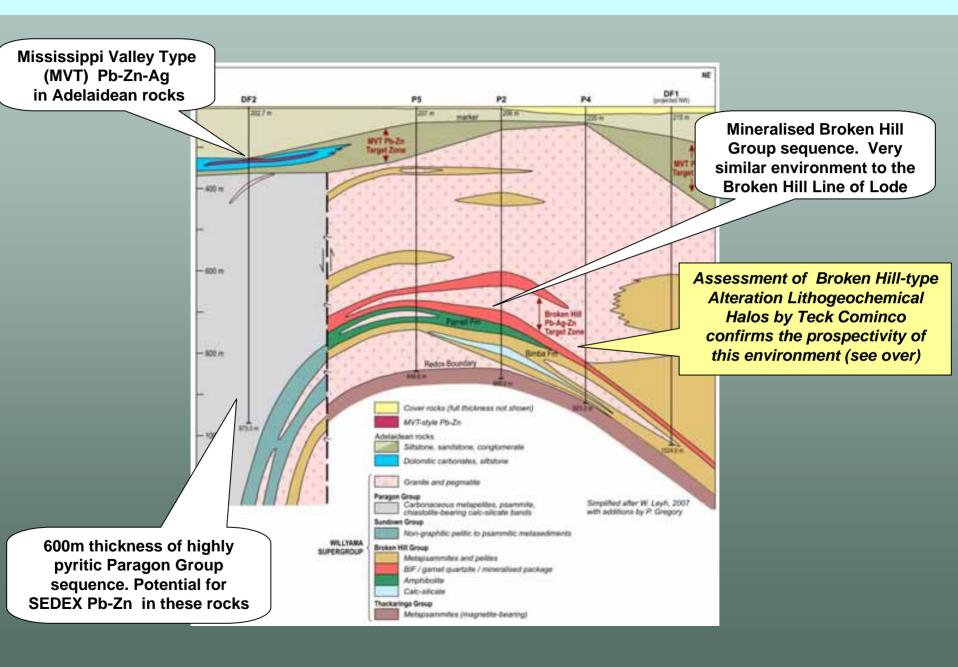
MUNDI PLAINS - DOME 5



DOME 5, CORE FROM HOLE DF2

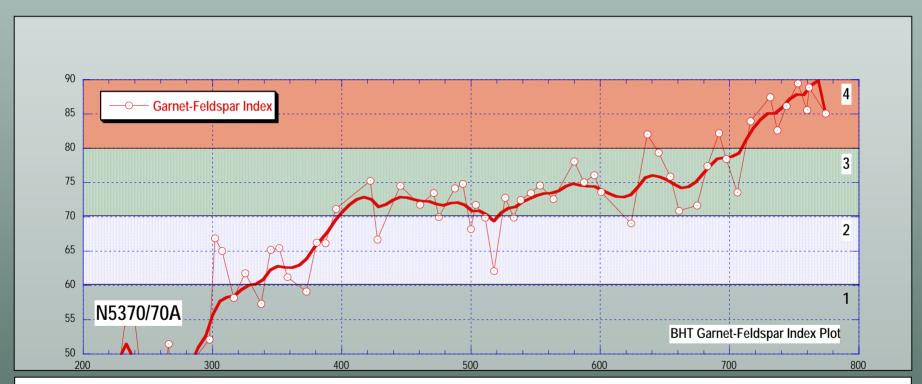


DOME 5 DRILL LONGSECTION



BHT ALTERATION INDEX IN BROKEN HILL LODE ENVELOPE

BHT alteration halos represent a visually subtle but lithogeochemically distinctive feature that can provide clear indications of proximity to significant BHT systems.

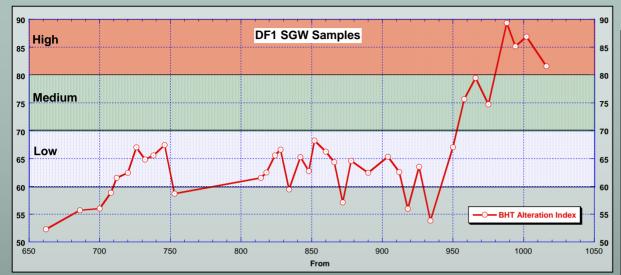


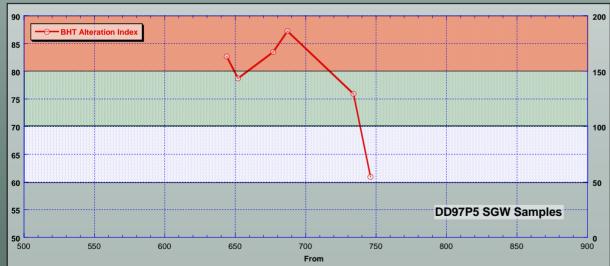
This is 'training' hole N5370/70A at Broken Hill in the stratigraphic footwall position.

Alteration Category 4 is ~100 metres thick down hole, while Category 3 is ~ 300 metres thick

The end of the hole is close to the start of the siliceous 'C lode style' envelope around economic mineralisation. All samples are 'barren' psammopelitic metasediments.

BHT ALTERATION INDEX IN DOME 5 HOLES DF1 AND DD97P5





Teck-Cominco consultant concludes:

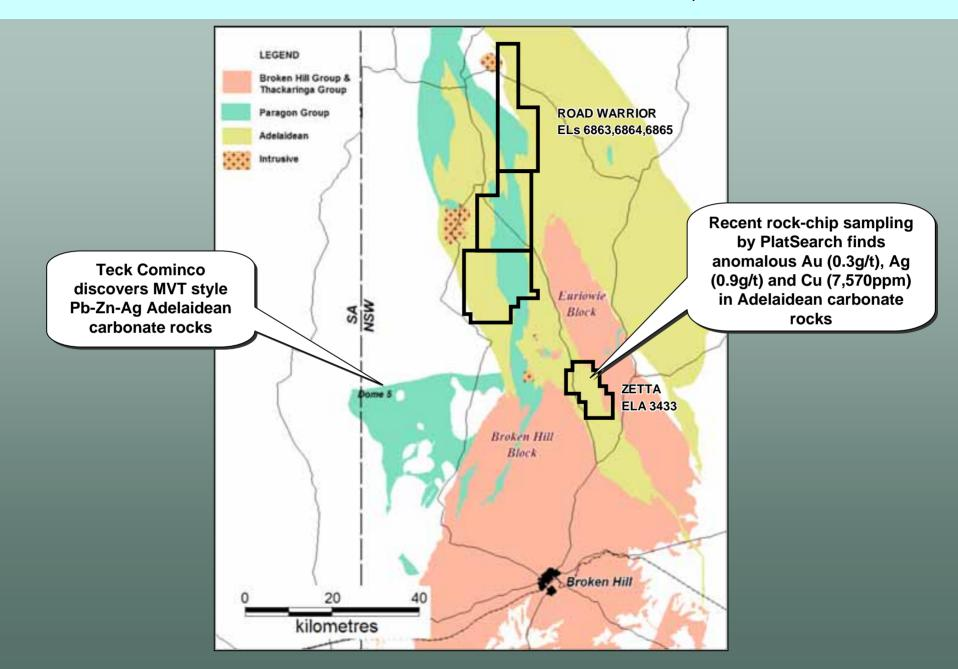
"Plotting the BHT Alteration Index signatures in DF1 and DD97P5 at the same down hole scales indicate their similarity.

The relatively narrow zones of medium intensity alteration indicate that in comparison to halos around known BHT deposits these intersections should not be regarded as proximal (within hundreds of meters) of more significant mineralization.

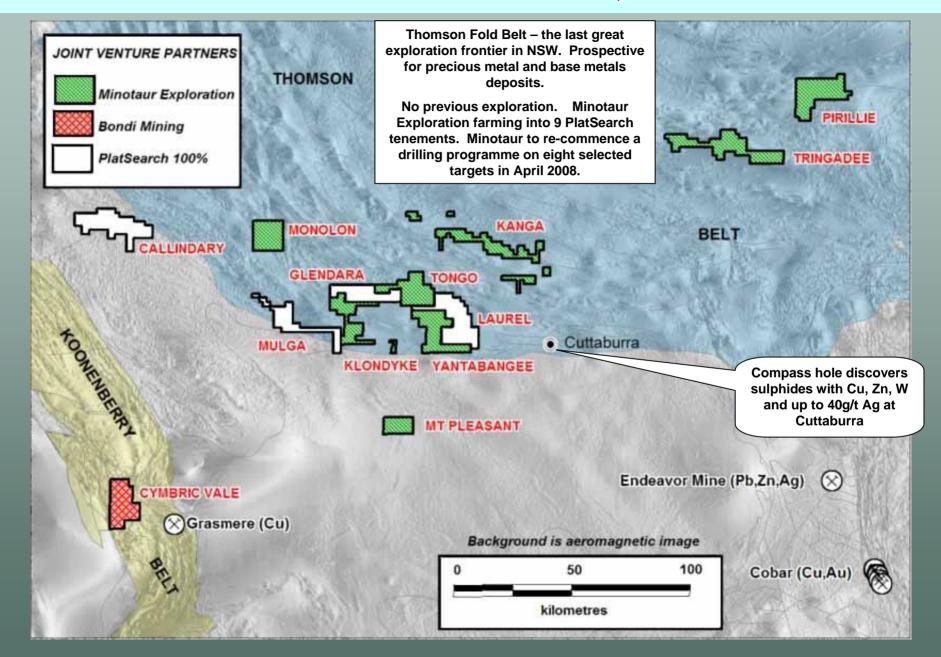
However, the occurrence of coherent high intensity signatures indicate these are part of a highly significant BHT system worthy of aggressive testing.

In both cases the full extent of the alteration is masked by intrusions of granitic pegmatite, complicating accurate definition."

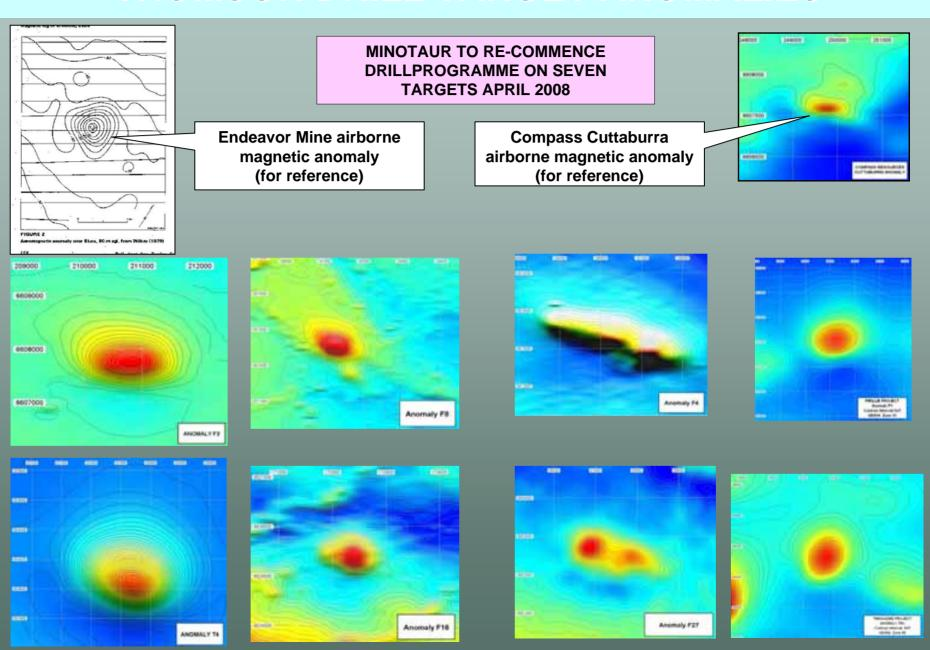
NEW TENEMENTS FOR MVT AND SEDEX PB-ZN-AG, AT BROKEN HILL



THOMSON FOLD BELT, NSW



THOMSON DRILL TARGET ANOMALIES

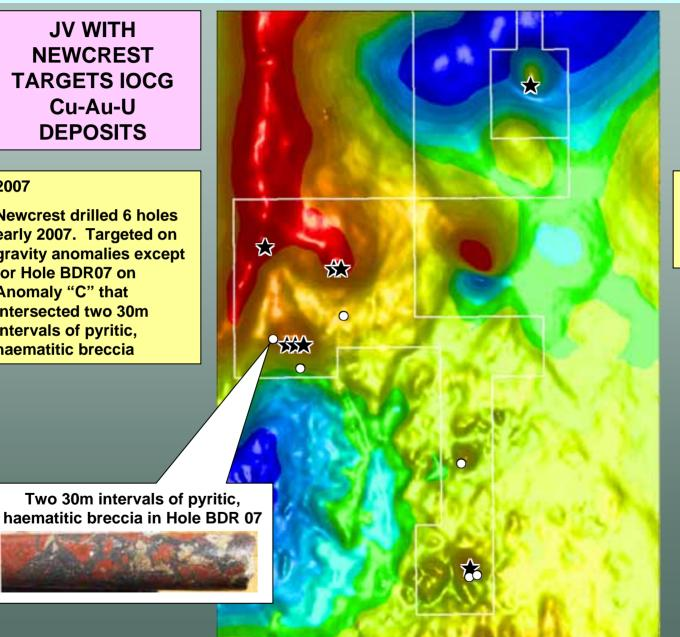


BENAGERIE PROJECT, SA

JV WITH NEWCREST TARGETS IOCG Cu-Au-U **DEPOSITS**

2007

Newcrest drilled 6 holes early 2007. Targeted on gravity anomalies except for Hole BDR07 on Anomaly "C" that intersected two 30m intervals of pyritic, haematitic breccia



2008

Newcrest currently drilling 7 holes on discrete magnetic anomalies

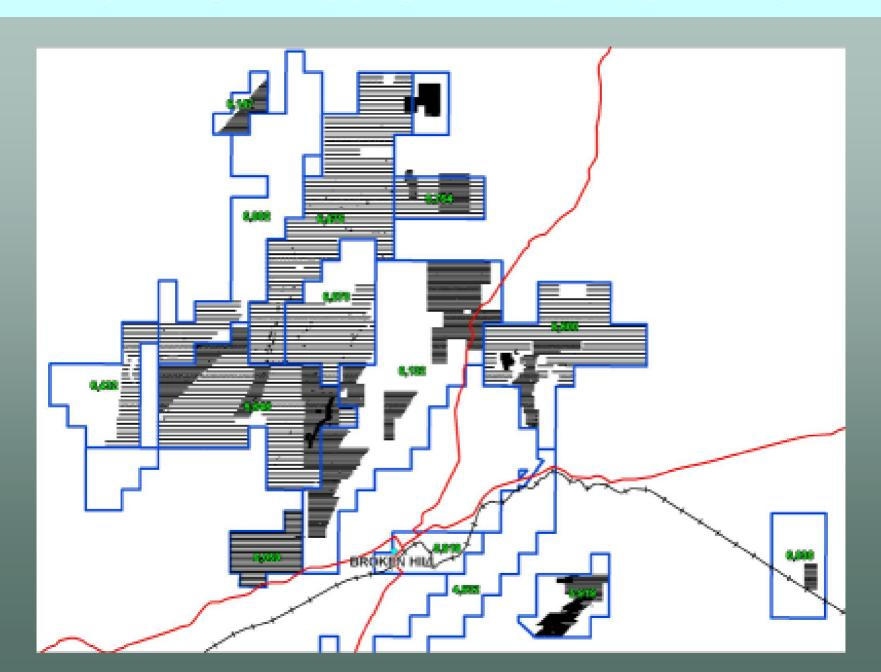
ZINSEARCH PROJECT, BROKEN HILL, NSW

CBH/PLATSEARCH JV SEEKING BHT STYLE PB-ZN-AG DEPOSITS

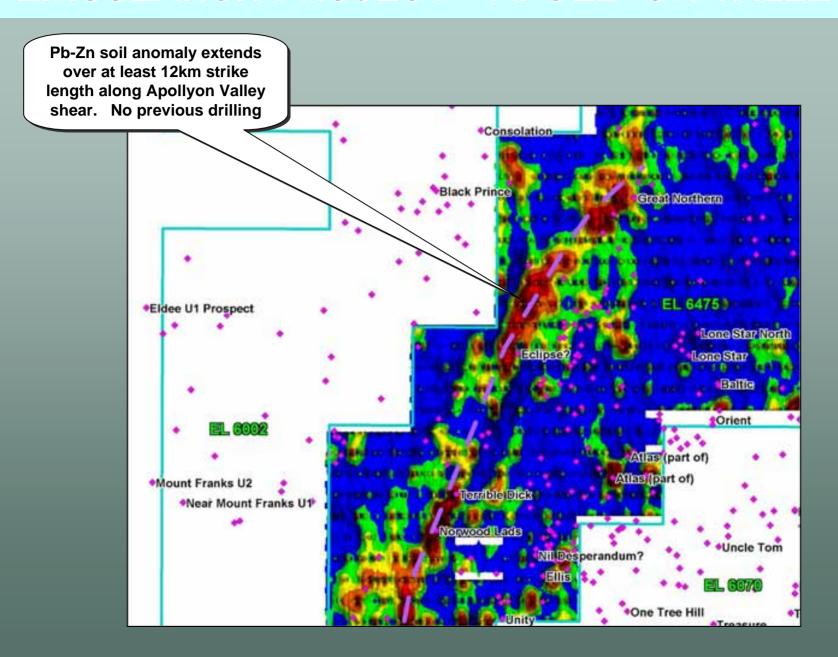
- Over 53,000 sites sampled with the Niton portable XRF instrument
- Many strike extensive, strong, Pb-Zn soil anomalies defined
- No previous drilling in most cases
- CBH currently doing conventional soil geochemistry over high priority Niton anomalies to refine drilling targets
- Drilling programme expected to commence in 3rd quarter 2008



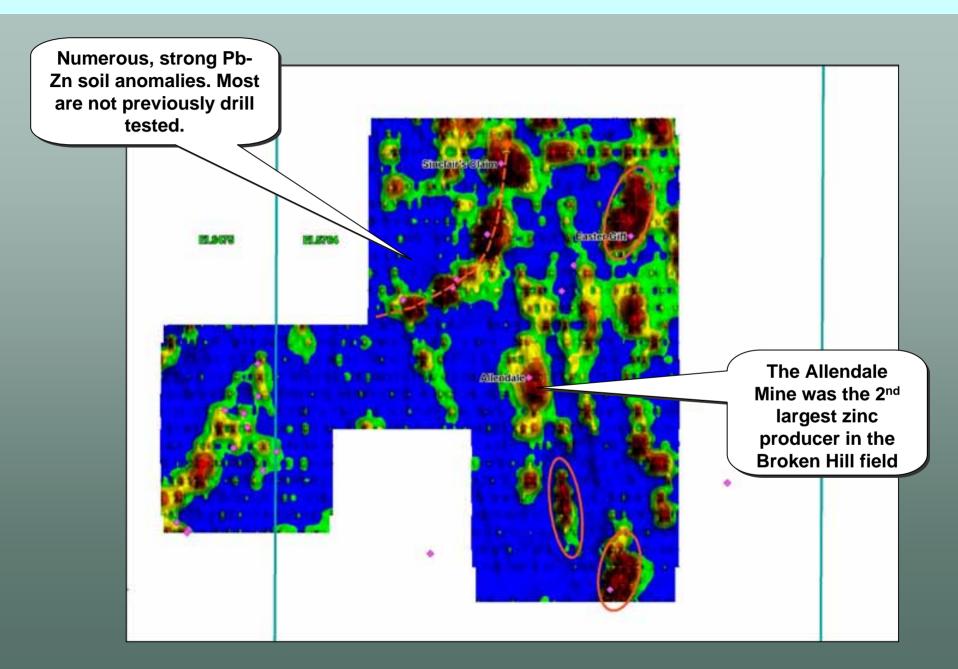
ZINSEARCH PROJECT - NITON COVERAGE



ZINCSEARCH PROJECT - APOLLYON VALLEY EL



ZINCSEARCH PROJECT - YANCO GLEN EL



DISCLAIMER

• This presentation contains forward looking statements that are subject to risk factors associated with resources businesses. It is believed that the expectations reflected in these statements are reasonable but they may be affected by a variety of variables and changes in underlying assumptions which could cause actual results or trends to differ materially, including but not limited to: price fluctuations, actual demand, currency fluctuations, drilling and production results, reserve estimates, loss of market, industry competition, environmental risks, physical risks, legislative, fiscal and regulatory developments, economic and financial market conditions in various countries and regions, political risks, project delay or advancement, approvals and cost estimates.

All references to dollars, cents or \$ in this presentation are to AUS\$ currency, unless otherwise stated.